TEXAS HERITAGE TRACE



Capitol Area Council



TRAIL REQUIREMENTS:

- 1. There should be at least one adult for each 10 hikers. A group must have an adult leader at all times on the trail. The Boy Scouts of America policy requires two adult leaders on all Scout trips and tours.
- 2. Groups should stay together while on the hike. (Large groups may be divided into several groups.)
- 3. Upon completion of the trail the group leader should send an Application for Trail Awards with the required fee for each hiker to the Capitol Area Council Center. (Only one patch for each participant.) The awards will be mailed or furnished as requested by the group leader. Note: All of Part One must be hiked and all points (1-15) must be visited. Part Two is optional.



HIKER REQUIREMENTS:

- 1. Any registered member of the Boy Scouts of America, Girl Scouts, or other civic youth group may hike the trail.
- 2. Meet all Trail requirements while on the hike.
- 3. The correct Scout uniform should be worn while on the trail. Some article (T-shirt, armband, etc) should identify other groups.
- 4. Each hiker must visit the historical sites, participate in all of his/her group's activities, and answer the "On the Trail Quiz" to the satisfaction of his/her leader.

Other places of interest you may wish to visit are:

Zilker Park and Barton Springs
Elisabet Ney Museum
Hike and Bike Trail
Camp Mabry
Lake Travis

Lake Travis
Lake Austin

Barton Springs Road 304 E. 34th. Street along Town Lake

38th. Street FM #620 FM # 2222

ACCOMODATIONS:

McKinney Falls State Park, 5805 McKinney Falls Parkway, Austin, TX 78744, tel. 512/243-1643. Entrance fee. Wheeled camper, tent sites, group screened shelters and primitive tent areas, fee. Swim-lake, surfaced bicycle trails, picnicking, grills, park naturalist, nature trails.

Emma Long Metropolitan Park, City Park Road, Austin Parks Dept., Box 1088, Austin, TX 78767, tel. 512/346-1831. Entrance fee. Wheeled camper sites and other camp area, fee. Swimlake, big sandy beach; fish, trail bike area w/permit.

Barton Springs (Zilker Park); located near downtown Austin. Overnight camping is **NOT** permitted but the 485-acre park is Austin's largest and offers a beautiful setting for picnics. Tables and fire pits are available. Swim in the constant 68° F. spring-fed Barton Springs Pool, a favorite local swimming hole for about 10,000 years. Tel. 512/476-9044 for pool.

RELIGIOUS SERVICES:

All denominations and faiths can be found within a short walking distance of the Capitol grounds in downtown Austin. Consult the phone directory for your church or synagogue preference.

EATING:

There are numerous restaurants close to the trail. Popular 'fast food' restaurants can be found along the west side of the University of Texas campus along Guadalupe St.

REMINDER:

Awards are not given until the participant has completed the trail requirements.

EMERGENCY PHONE NUMBER: Dial 911.

AUSTIN CONVENTION AND VISITOR'S BUREAU:

301 Congress Ave., Ste. 200 Austin, TX 78701

78701 800/962-2282

The Texas Heritage Trail

The Texas Heritage Trail is divided into two parts. Part One tells the early history of this great state and is required to earn this trail award. Part Two emphasizes its recent history and is optional. To allow sufficient time to enjoy and appreciate its significance, it is recommended that each part be hiked on separate days.

Part One

Avenue Bridge. At this location you will find a marker telling of the War Between the States (1). Also at this corner is a display of the classic grid for the original city plan of 1839, an illustrated 1889 layout and a 1989 aerial view of Austin. Congress Avenue is listed on the National Register of Historic Places and in 1984 that listing took on even deeper meaning when mastodon bones were uncovered during excavation at a construction site in the 300 block. The unearthed bones indicate prehistoric elephants roamed here around ten thousand years ago.
Go north on Congress Avenue and turn right onto 5 th St. toward Neches St. At 409 E. 5 th St. (Brush Park) is the O. Henry Home and Museum. (2) William Sidney Porter, the man who became famous under the pen name O. Henry, lived in this 1886 Queen Anne-style cottage from 1893 to 1895. In the Museum you can see the desk where he wrote his best-known story, "The Gift of the Magi."
Return to Congress Ave. by way of Sixth St. Observe the restoration of many nineteenth-century buildings including the famous Driskill Hotel. On the east side, at 713 Congress, you will find a marker that tells of the Republic of Texas (3). This is the address for the Paramount Theater, one of the nation's most beautifully detailed historic performing arts theaters.
Continue on Congress to the north side of Eighth St. and turn west. Up the hill at 124 W. 8 th St. is the location of the first capitol of the Republic of Texas (three markers) (4).
Backtrack to Congress Avenue. Travel on the west side north to the southwest corner of Eleventh and Congress. Here, next to the Old Bakery (1876), you will find the preserved ruins of a building used as a temporary Capitol of Texas (5).
To the south of the ruins you will discover a path of red brick leading west toward a fine old mansion with white columns. Follow the red brick path to the mansion that has been the residence of every Texas governor since 1856. Enjoy the gardens and tour the first floor of the

mansion (6). Tours open 10 AM to 12 Noon, Tuesday through Thursday except state holidays. Call - 512/305-8524 Return to Congress Ave., turn north and enter the Capitol grounds. Tour the centerpiece of Austin, the Capitol Building (1888) which was modeled after the nation's Capitol in Washington, D.C. Free Capitol tours are given every 15 minutes, seven days a week. (7). While at the Capitol Complex explore the grounds and learn about our heroes. In the \bigcap northwest section of the Capitol Grounds is a replica of the Statue of Liberty, erected in 1951 by the Boy Scouts of America. A message in a time capsule was buried at the base of the statue. Read the plaque to find when Scouts will be opening the capsule. (8). At the southeast corner of the capitol complex you will find the Lorenzo de Zavala State Archives and Library, 1201 Brazos St. Here you will view some of the state's most important documents and collections (9). Your trail turns east along Eleventh St. Read the street signs you will find the names of the rivers of East Texas. They are in the order that you would encounter them if you were to travel East across Texas. Turn north on Trinity. At the inter-section with Twelfth St. is Waterloo Park (10). This is a good site for a picnic lunch. Backtrack to Eleventh St. South of the street, standing 165 feet high, you will see a wonder of the 1890's (11). This tower and 30 like it were installed in 1895 to "bathe" Austin in "moonlight" 365 nights a year. These towers are listed on the National Register of Historic Places. Seventeen towers are located throughout Austin and are the only surviving and functioning lighting towers in the nation. Continue east and you will come to Red River St. Here you will find many fine old buildings being used as a center for culture – Symphony Square (12). Carefully cross Interstate 35 eastward on 11th St. You will soon be out of the original plotted township of Austin. Take a slight left onto Rosewood Ave. Turn left onto Angelina St. The George Washington Carver Museum is on the right at 1165 Angelina. This one-room building (1926) once served as Austin's first public library. The library was later remodeled and renamed for the well-known African-American educator, George Washington Carver. (13) The museum opened in 1980 and is the first local African-American history museum in Texas. Journey south on Angelina back to 11th St. Cross 11th St. to the Texas State Cemetery – "The Arlington of Texas." The cemetery is the resting place of Stephen F. Austin and other

Texas heroes (14). Enter with reverence and please be mindful of cemetery etiquette, being careful to walk between and around gravesites.				
Exit to the west onto Navasota Street. Travel south to 9 th St. Turn right and proceed to San Marcos. To your left, at 802 San Marcos you will find the French Legation. Tour Austin's oldest known building, built in 1841 by the French Charge d'Affaires to the Republic of Texas. It was the only foreign diplomatic post of the Republic of Texas. (15). Tour opens 1 to 5 PM Tuesday through Friday.				
The first part of your journey is finished. During this short day, you have walked only five miles. You have also journeyed through nearly a century and a half of a heritage of a great state and her people. Part two follows.				
Part Two				
Your journey over the second part of the trail starts at the north entrance to the capitol grounds (Fourteenth and Congress Ave.) You are in the midst of a complex of buildings that house many of the agencies of the State of Texas.				
Follow Congress north to the intersection with Martin Luther King, Jr. Blvd. If you were watchful you found the names of more of the Honored People of Texas and saw many fine buildings. Turn west on MLK Jr. Blvd. and travel to University Ave.				
Follow University north to Twenty-First St. Guarding the entrance to the south mall of the University of Texas is the Littlefield Memorial Fountain, erected in 1932 as a memorial to the students who were in World War I. (16)				
Continue northward along the south mall of the University to the Texas Tower. Enjoy the campus at your leisure. (17) From the Texas Tower a mall leads you east to a street named for the battle that won Texas her Independence, San Jacinto.				
☐ Look to the right, across San Jacinto, and you will see the home of the Texas Longhorns - Royal-Memorial Stadium. (18)				
Turn north at the intersection with Trinity and you will find the Texas Memorial Museum. (19) Here you will find many interesting exhibits relating to early Texas history. A small building to the north of the museum entrance contains examples of dinosaur trackways imprinted 105 million years ago near present day Glen Rose, Texas.				

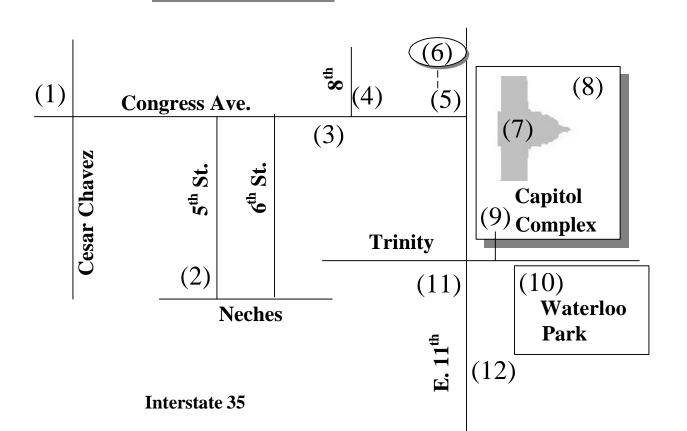
Return to Twenty-third St. and look east. As you walk along 23rd St. toward the Lyndon B. Johnson Library, (20) reflect upon what you have learned about a great State and look forward to what you are about to learn about a Great Nation. You have reached Trail's end.

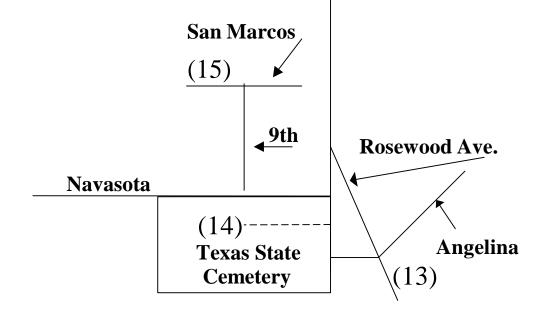
MAP KEY - PART ONE

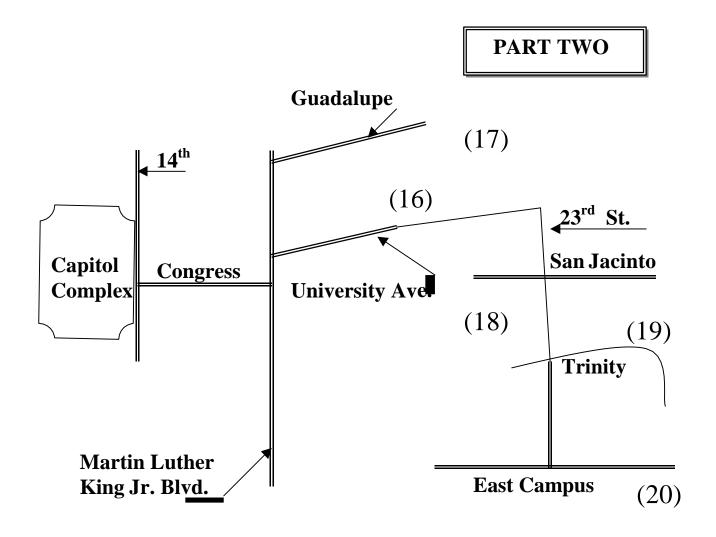
- (1) Marker describing Austin during the Civil War.
- (2) Brush Park, O. Henry Home and Museum, 409 E. 5th St.
- (3) Historical marker, marks the site of the offices of the War and Adjutant General's Departments, the Republic of Texas. (1839)
- (4) Historical markers, mark the site of the first capitol of the Republic of Texas and the State of Texas. (1839-1853)
- (5) Temporary Capitol, foundation ruins and historical marker. (1882-1888)
- (6) The Governor's Mansion, 1010 Colorado.
- (7) State Capitol building, 11th and Congress.
- (8) Statue of Liberty, erected in 1951 by the Boy Scouts of America.
- (9) Lorenzo De Zavala State Archives & Library, 1201 Brazos.
- (10) Waterloo Park
- (11) Moonlight Tower
- (12) Symphony Square cultural center.
- (13) George Washington Carver Museum 1165 Angelina.
- (14) Texas State Cemetery "The Arlington of Texas"
- (15) French Legation 802 San Marcos St.



PART ONE







MAP KEY – PART TWO

- (16) Littlefield Memorial Fountain, W. 21st St. & University Ave.
- (17) The Tower at The University of Texas Campus
- (18) Royal-Memorial Stadium, home of the Texas Longhorns
- (19) Texas Memorial Museum, 2400 Trinity
- (20) The Lyndon B. Johnson Library and Museum, 2313 Red River

Texas Heritage Trail Quiz

	Scout:			
	Troop: Date:			
1.	Theriver runs through the city of Austin.			
2. The first capitol building was at the site of the present				
3.	3. The Old Bakery stands next to the ruins of the building used as the temporary of Texas.			
4.	It was built in 1856. The wood in its pillars and the interior wood are cedar that was brought from Bastrop, Texas by wagon.			
5. On the Capitol grounds, locate the monument relating to Scouting. Did you find the parking the site of the Bicentennial time capsule? When will it be opened?				
6.	List the four statues or memorials on the Capitol grounds that impressed you the most. 12.			
	3			
7.	How high is the Capitol Dome?			
8.	What material makes up the exterior walls of the State Capitol?			
9.	is considered the Father of Texas. His is one of two statues standing in the lobby of the Capitol. The statues are of Italian marble and were sculpted by			
10	was the first woman governor of the State of Texas.			

	in terrazzo on the floor of the South entrance foyer. These fought on Texas soil.
12. What does the "F" in Stephen F.	Austin stand for?
13.A composite terrazzo design of the List the nations represented by the	ne "Seals of the Nations" is in the center of the rotunda floor. ne six seals:
1)	4)
2)	5)
3)	6)
	ry are depicted by the two immense paintings on the back
<u>-</u>	strum in the House of Representatives is the original flag
	the Republic of Texas and their portraits are was the last President to serve the Republic?
<u>-</u>	a small one-room frame building (1926-1933.) Housed in ary is a museum that pays tribute to the well-known African
18.Locate the grave of a lady famou What is her name? flown at what famous battleground	s in the fight for Texas Independence. Her Lone Star Flag was and?
	city served as the only foreign embassy of the Republic of building?
20. "Texas" comes from the Hasina	i Indian word "tejas," which means:

Note: All questions must be answered



Some Texas Trivia

State Pledge: Honor the Texas Flag.

I pledge allegiance to thee, Texas, one and indivisible.

State Motto: Friendship State Mammal: Longhorn

State Dish: Chili State Nickname: The Lone Star State

"Texas" comes from the Hasinai Indian word "tejas," which means friends or allies.





Acknowledgments:

Members of Boy Scout Troop 93, Capitol Area Council, have endeavored to update and expand the *Texas Heritage Trail*. We also wish to acknowledge the work of Boy Scout Troop 421, Capitol Area Council, who last updated this project in 1985. We have tried to build upon their effort, which forms the foundation of our contribution.

NOTES:

TRAIL EVALUATION

- Were the directions and maps clear, easy to follow and useful to you?
 Did you find the trail interesting?
 Were there any points of interest that should be added? Deleted?
- 4. Comments and/or suggestions:

Application for Awards

Can be processed at:

Capitol Area Council, BSA 12500 North IH 35 Austin, TX 78753-1312 Telephone 512-926-6363 or 1-800-444-1910

n